



The School-Based Health Alliance Children's Health and Education Mapping Tool





School-Based Health Alliance Transforming Health Care for Students

Our Focus

The School-Based Health Alliance Works to Support & Grow SBHCs

Policy



Establishes and advocates for national policy priorities

Standards



Promotes
high-quality clinical
practices and
standards, including
for telehealth

Data



Supports data collection and reporting, evaluation, and research

Training



Provides training, technical assistance, and consultation

We support the improvement of students' health via school-based health care by supporting and creating community and school partnerships www.sbh4all.org

Children's Health and Education Mapping Tool





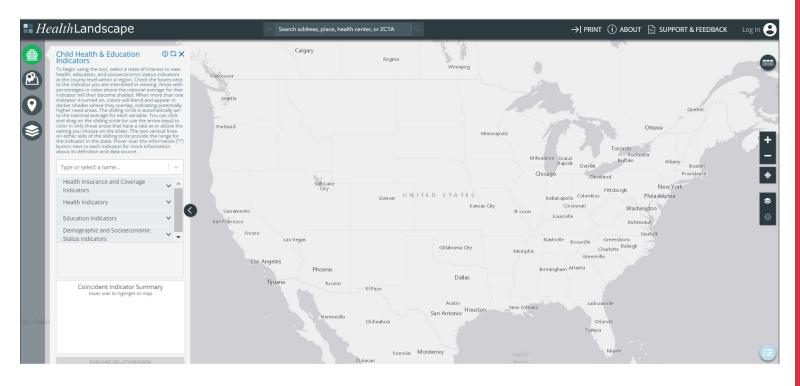
The School-Based Health Alliance's Children's Health and Education Mapping Tool is a free, interactive resource for individuals seeking to address chronic inequities among low income children and adolescents.





Children's Health and Education Mapping Tool

- Launched in 2014
- Uses Geographic Information System (GIS) mapping, used in public health, to look at overlay data by location, map health disparities, and determine areas of need



http://data.sbh4all.org/sbhadb/maps

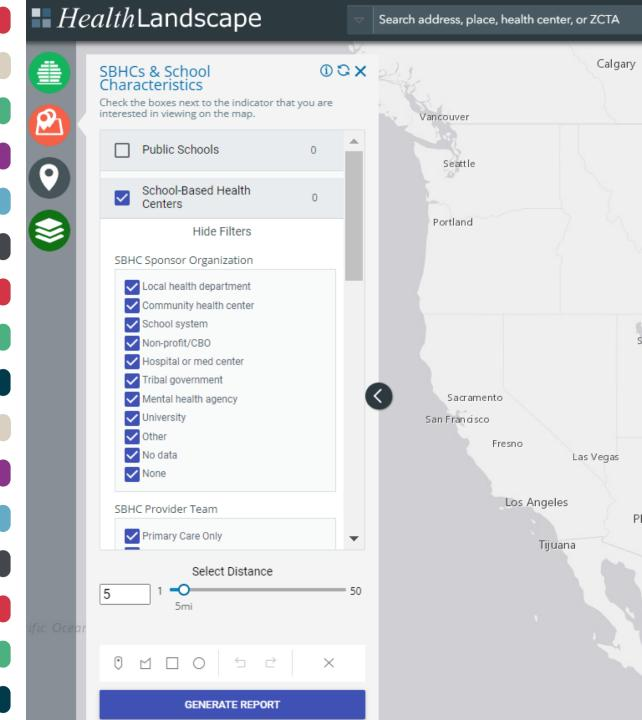


Data Sources*

- 2021 SBHA National Survey
- 2016-2017 SBHA National Census
- CDC Social Vulnerability Index
- Universal Data System (UDS) Mapping
- US Census Bureau's American Community Survey
- National Center for Education Statistics Natality
 Files
- CDC's Diabetes Interactive Atlas
- US Department of Agriculture Food Atlas
- Comprehensive Affordability Strategy Data



*data layers limited to county level





Use the Children's Health and Education Mapping Tool to:

- 1. Assess Community Health
- 2. Identify Areas of Need
- 3. Plan
- 4. Examine Characteristics of Public Schools and SBHCs
- 5. Collaborate
- 6. Advocate
- 7. Fundraise





Key Features

Facilitate Connections

- Visualize locations of schools and community health care providers to explore potential partnerships
- Displays SBHC and Health Center information to indicate which schools have existing relationships with providers
- Filter to display public schools of interest (Title 1 eligible, grades served, free and reduced lunch rate)

Assess Community Needs

- Users can view data that are traditionally reported in separate silos and search, map, and download these indicators
- Can view the locations of SBHCs, schools, and community partners, and strategically plan for future expansion of SBHCs

Public Health Emergency Mobilization

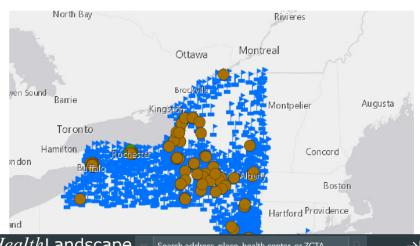
- Assist with mobilization for school districts to map data needed for assistance in pandemic mitigation strategies
- Streamline emergency preparedness efforts of where the work is being done and how to target different areas in the future

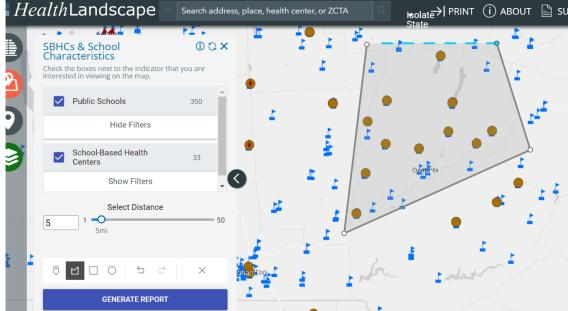


Tools for Developing Resources

- Upload user data to map points and aggregate geography data
- Customize the display
 - Create boundaries
 - Arrange and change the opacity of layers
 - Isolate a state of interest for a more focused report
- Export data file
- Download reports and maps
 - Add titles, legends, change between portrait and landscape view of the map











Data Limitations

- 1. The <u>data is not live</u>. Please check the data sources to see the year(s) of data reflected on the map for locations and health and education indicators. School-based health center locations are updated based on responses to SBHA's last National Census of School-Based Health Centers. SBHCs may have opened or closed since the previous data update.
- 2. The Child Health & Education Indicator data is at the county level. Variations may exist within counties that the data do not show.
- 3. The Mapping Tool cannot explain causation of Child Health & Education Indicator values.
- 4. The Mapping Tool does not testing for statistically significant differences between populations or locations.





Accessing Additional SBHC Data

To access additional data from the National School-Based Health Care Census, email research@sbh4all.org.

Recommended Citation

School-Based Health Alliance (2022). The School-Based Health Alliance Children's Health and Education Mapping Tool. Washington, DC: School-Based Health Alliance. https://data.sbh4all.org/sbhadb/maps/

Funding and Development Acknowledgement

SBHA's Evaluation and Quality Panel provided initial support in shaping the vision of the Mapping Tool. SBHA received funding from the Atlantic Philanthropies, Aetna Foundation, Bechtel Foundation, and the Bureau of Primary Health Care to support the original development of the tool.

This publication was made possible by grant number 6 U3FCS41782-01-01 from the Health Resources and Services Administration (HRSA), Bureau of Primary Health Care. Its contents are solely the authors' responsibility and do not necessarily represent the official views of HRSA.

